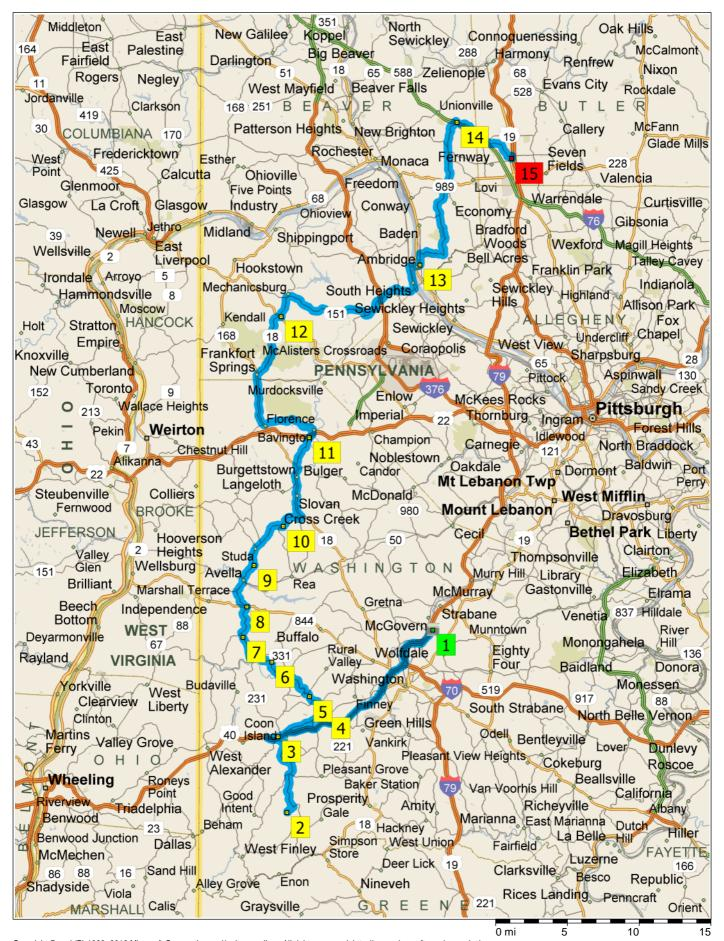
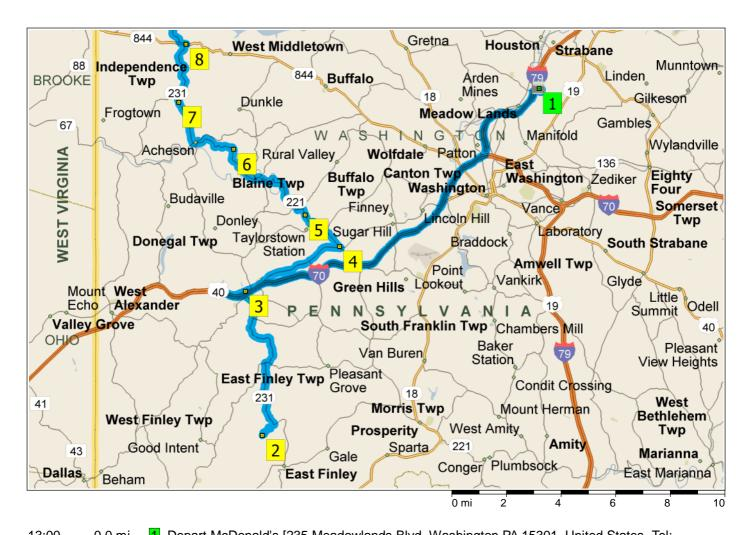
Last Drive 2016 Rev F

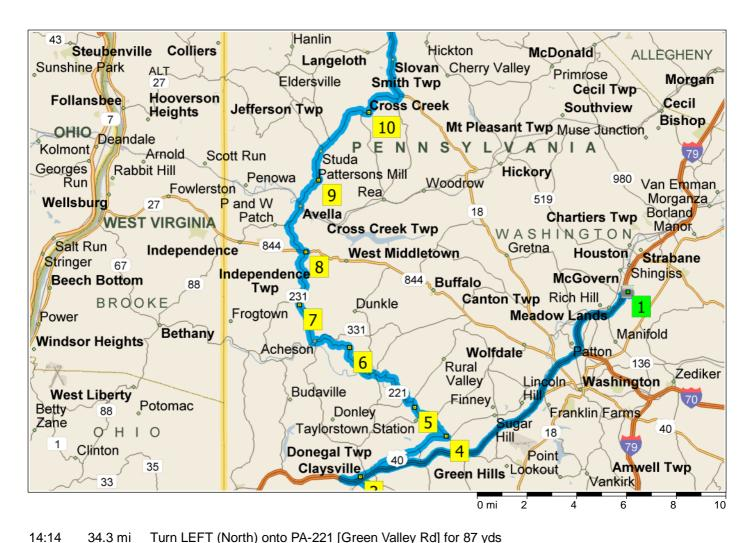
109.1 miles; 4 hours, 7 minutes

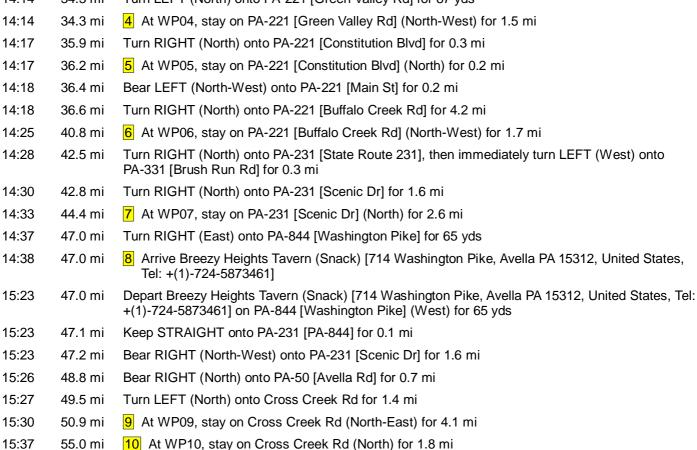


Copyright © and (P) 1988–2012 Microsoft Corporation and/or its suppliers. All rights reserved. http://www.microsoft.com/mappoint/
Certain mapping and direction data © 2012 NAVTEQ. All rights reserved. The Data for areas of Canada includes information taken with permission from Canadian authorities, including: © Her Majesty the Queen in Right of Canada, © Queen's Printer for Ontario. NAVTEQ and NAVTEQ ON BOARD are trademarks of NAVTEQ. © 2012 Tele Atlas North America, Inc. All rights reserved. Tele Atlas and Tele Atlas North America are trademarks of Tele Atlas, Inc. © 2012 by Applied Geographic Solutions. All rights reserved. Portions © Copyright 2012 by Woodall Publications Corp. All rights reserved.



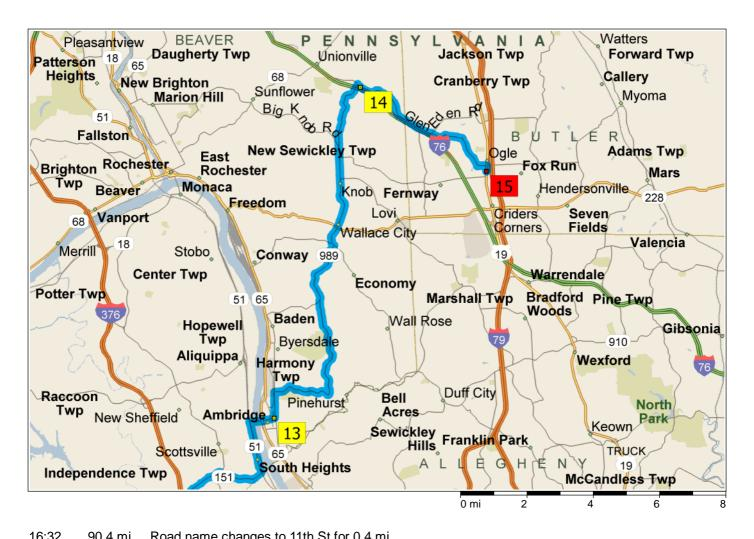
13:00	0.0 mi	Depart McDonald's [235 Meadowlands Blvd, Washington PA 15301, United States, Tel: +(1)-724-7451603] on Meadowlands Blvd (East) for 0.2 mi
13:00	0.2 mi	Turn RIGHT (West) onto Racetrack Rd for 0.3 mi
13:01	0.5 mi	Take Ramp (LEFT) onto I-79 [Raymond P Shafer Hwy] for 3.4 mi towards I-79 S / Washington Pa
13:04	3.8 mi	At exit 38, take Ramp (RIGHT) onto I-70 for 11.8 mi towards I-70 W / Wheeling
13:15	15.6 mi	At exit 6, turn RIGHT onto Ramp for 0.2 mi towards PA-231 / Claysville
13:15	15.8 mi	Turn RIGHT (North) onto Old National Pike, then immediately turn RIGHT (East) onto US-40 [Route 40 W] for 0.7 mi
13:17	16.5 mi	Turn RIGHT (South) onto PA-231 [Bell Ave] for 0.2 mi
13:17	16.7 mi	Keep STRAIGHT onto PA-231 [E Finley Dr] for 6.0 mi
13:27	22.7 mi	Bear RIGHT (South) onto Templeton Run Rd for 0.2 mi
13:29	22.9 mi	Turn RIGHT to stay on Templeton Run Rd for 0.4 mi
13:32	23.4 mi	2 Arrive East Finley Park [Templeton Run Rd, Claysville PA 15323, United States]
13:52	23.4 mi	Depart East Finley Park [Templeton Run Rd, Claysville PA 15323, United States] on Templeton Run Rd (North-East) for 0.4 mi
13:56	23.8 mi	Turn LEFT to stay on Templeton Run Rd for 0.2 mi
13:57	24.0 mi	Bear LEFT (North) onto PA-231 [E Finley Dr] for 6.1 mi
14:08	30.1 mi	Keep STRAIGHT onto PA-231 [Bell Ave] for 142 yds
14:08	30.2 mi	Turn RIGHT (East) onto US-40 [PA-231] for 98 yds
14:08	30.2 mi	3 At WP03, stay on US-40 [PA-231] (East) for 0.2 mi
14:09	30.5 mi	Keep STRAIGHT onto US-40 [Main St] for 0.1 mi
14:09	30.6 mi	Keep STRAIGHT onto US-40 [Historic National Rd] for 3.7 mi







56.9 mi	Turn LEFT (North-West) onto PA-18 [Smith Township State Rd] for 3.9 mi
60.7 mi	Turn RIGHT (North-East) onto Bavington Rd for 2.3 mi
63.0 mi	11 At WP11, stay on Bavington Rd (North-East) for 0.7 mi
63.7 mi	Turn LEFT (West) onto Steubenville Pike for 3.7 mi
67.4 mi	Bear RIGHT (North-West) onto PA-18 [Route 18] for 3.7 mi
71.1 mi	Bear RIGHT (East) onto PA-18 [State Route 18] for 3.9 mi
75.0 mi	Keep STRAIGHT onto PA-18 [Route 18] for 1.0 mi
76.0 mi	12 At WP12, stay on PA-18 (North) for 54 yds
76.0 mi	Bear LEFT (North) onto PA-18 [Route 18] for 0.7 mi
76.7 mi	Keep STRAIGHT onto PA-18 [State Route 18] for 0.8 mi
77.5 mi	Keep STRAIGHT onto PA-151 [PA-18] for 32 yds
77.5 mi	Bear RIGHT (East) onto PA-151 [State Route 151] for 1.6 mi
79.1 mi	Keep STRAIGHT onto PA-151 [Route 151] for 1.0 mi
80.1 mi	Bear LEFT (East) onto PA-151 [State Route 151] for 5.2 mi
85.3 mi	Bear LEFT (North-East) onto PA-151 for 0.5 mi
85.8 mi	Bear LEFT (North) onto PA-151 [Gringo Rd] for 1.2 mi
87.0 mi	Bear RIGHT (South) onto PA-151 [Laurel Rd] for 1.4 mi
88.4 mi	Turn LEFT (North) onto PA-51 [Jordan St] for 1.3 mi
89.7 mi	Bear RIGHT (North) onto PA-51 [Constitution Blvd] for 153 yds
89.8 mi	Keep LEFT onto Ramp for 0.2 mi towards Ambridge
90.0 mi	Turn RIGHT (East) onto Ambridge-Aliquippa Bridge for 0.4 mi
	60.7 mi 63.0 mi 63.7 mi 67.4 mi 71.1 mi 75.0 mi 76.0 mi 76.0 mi 77.5 mi 77.5 mi 77.5 mi 80.1 mi 85.3 mi 85.8 mi 87.0 mi 88.4 mi 89.7 mi 89.8 mi



16:32	90.4 mi	Road name changes to 11th St for 0.4 mi
16:34	90.8 mi	13 At WP13, stay on 11th St (East) for 32 yds
16:34	90.8 mi	Turn LEFT (North) onto PA-989 [Duss Ave] for 0.8 mi
16:36	91.6 mi	Turn RIGHT (East) onto PA-989 [24th St] for 0.2 mi
16:37	91.7 mi	Bear RIGHT (East) onto PA-989 [Breitenstein Rd] for 0.8 mi
16:38	92.5 mi	Bear RIGHT (East) onto PA-989 [Ridge Rd Ext] for 5.9 mi
16:48	98.4 mi	Turn LEFT (North-West) onto PA-989 [Conway Wallrose Rd] for 142 yds
16:48	98.5 mi	Turn RIGHT (North) onto PA-989 [Dunlap Hill Rd] for 0.5 mi
16:49	99.1 mi	Keep STRAIGHT onto PA-989 [Route 989] for 3.7 mi
16:55	102.8 mi	Keep STRAIGHT onto PA-989 [Wallace City Rd] for 1.0 mi
16:57	103.8 mi	Turn RIGHT (South-East) onto Glen Eden Rd for 0.1 mi
16:57	103.9 mi	14 At WP14, stay on Glen Eden Rd (East) for 2.8 mi
17:02	106.6 mi	Turn RIGHT (South) onto Unionville Rd for 2.0 mi
17:06	108.6 mi	Turn LEFT (East) onto Ogleview Rd for 0.3 mi
17:07	108.9 mi	Turn RIGHT (South) onto US-19 [Perry Hwy] for 0.2 mi
17:07	109.1 mi	15 Arrive Domenico's Ristorante

Route summary

Total journey cost	\$12.12
Driving distance	109.1 miles
Trip duration	4 hours, 7 minutes
Driving time	3 hours, 2 minutes
Crow's flight distance between all stops	82.3 miles

Route segment details

From	То	Method	Distance	Driving time
McDonald's	East Finley Park	Quickest	23.4 miles	32 minutes
East Finley Park	WP03	Quickest	6.9 miles	15 minutes
WP03	WP04	Quickest	4.1 miles	5 minutes
WP04	WP05	Quickest	1.9 miles	3 minutes
WP05	WP06	Quickest	4.6 miles	8 minutes
WP06	WP07	Quickest	3.6 miles	7 minutes
WP07	Breezy Heights Tave	Quickest	2.6 miles	4 minutes
Breezy Heights Tave	WP09	Quickest	3.8 miles	7 minutes
WP09	WP10	Quickest	4.1 miles	6 minutes
WP10	WP11	Quickest	8.0 miles	13 minutes
WP11	WP12	Quickest	13.0 miles	20 minutes
WP12	WP13	Quickest	14.7 miles	22 minutes
WP13	WP14	Quickest	13.1 miles	23 minutes
WP14	Domenico's Ristora	Quickest	5.2 miles	10 minutes

Distance by state/province

State/Province	Distance	Driving time
Pennsylvania	109.1 miles	3 hours, 2 minutes